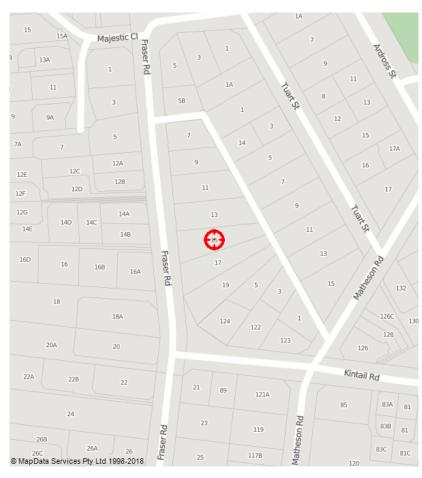
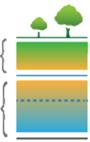


# Perth Groundwater Map

## 15 FRASER ROAD APPLECROSS 6153



Depth to Groundwater	
15.8 metres	
Depth of Water	
21.0 metres	



## Depths

Depth from ground level to:

Water table:	15.8 m
Base of Aquifer:	36.8 m

## Levels relative to AHD (~sea level):

Natural Surface:	16.8 m
Water table:	1.0 m
Base of Aquifer:	-20.0 m

## Water Quality

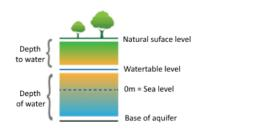
Groundwater Salinity:	1000-1500
Surface Geology Type:	Tamala Limestone: Aeolian calcarenite, variably lithified, leached quartz sand Qpcs
Iron Staining Risk:	Low risk
Garden Bore Suitability:	Suitable
Acid Sulfate Class:	No known risk
Public Drinking Water Source Areas (PDWSA):	N/A

	User Comments: The following comments were entered by the user
	Generated from Groundwater Map
ocs	

#### Depth to Groundwater

Estimates may fluctuate between 0.5 and 3m due to seasonal variation. Under normal circumstances, a garden bore will be drilled to a depth 10m below the water table. Add 10m to the depth-to-groundwater to estimate the drilling depth. Groundwater level contours are estimated based on recorded groundwater levels measured in May of 2003 (end of summer). Changes in groundwater and natural surface levels can occur over time, and it should be clearly understood that the Department of Water is not in a position to guarantee the accuracy of the data.

The data is not suitable for calculating the depth of water bodies such as rivers or lakes.



For further information, contact the Department of Water Information Line on (08) 6364 6505 or email: wir@water.wa.gov.au

#### **Groundwater Salinity**

The salinity of the groundwater below the Perth metropolitan area varies considerably. In general, areas underlain by sand or limestone will have access to groundwater with a quality that is suitable for watering household gardens.

Fresh	0-500 mg/L
Marginal	501-1000 mg/L
Brackish	1001-3000 mg/L
Saline	over 3000 mg/L

#### Surface Geology Type

Derived from 250k Geology dataset re-classified based on groundwater significance, it is comprised of Tertiary to Quaternary sediments of the Safety Bay Sand, Becher Sand, Tamala Limestone, Bassendean Sand, Gnangara Sand, Guildford Clay, Yoganup Formation and Ascot Formation. It consists of up to 90m sequences of sand, limestone, silt and clay. Similar to the Superficial formations of the Northern Perth Basin, the sand and limestone occurs at the coast, the Bassendean Sand and Gnangara Sands in the central Swan Coastal Plain, and clayey deposits of the Guildford Formation further east at the foot of the Darling and Gingin Scarps. The Gnangara Mound north of the Swan River and the Jandakot Mound south of the Canning River are the main flow systems. There are smaller flow systems such as the Safety Bay, Stake Hill, Swan Helena, Cloverdale, Armadale, Byford and Serpentine mounds in the centre and south.

#### **Iron Staining Risk**

Many areas across the Perth metropolitan area are affected by surface staining from groundwater. The map does not include all locations that may have iron staining potential, and as soil strata are highly variable, bores should be checked to confirm the status of local iron staining risk.

The Iron Staining Risk theme is divided into two categories:

- High risk: Areas having an elevated iron / manganese staining risk.
- Low risk: Areas low in iron concentration, away from past or present wetlands with neutral to alkaline pH.

#### Garden Bore Suitability

The Garden Bore Suitability risk has been assessed as one of two classes:

- Suitable: Use of groundwater for domestic irrigation supported in preference to scheme water.
- Unsuitable: Additional domestic garden bores not supported as water quantity or quality may not be appropriate

To view the Departments policy on Garden Bores, see <u>https://www.water.wa.gov.au/\_\_\_\_\_data/assets/pdf\_\_file/0014/1706/99735.pdf</u>

#### **Acid Sulfate Class**

The disturbance risk has been assessed as one of three classes:

- Class 1: High risk of Acid Sulfate Soils occurring within 3m of natural soil surface.
- Class 2: Moderate risk of Acid Sulfate Soils occurring within 3m of natural soil surface
- Class 3: Low risk of Acid Sulfate Soils occurring within 3m of natural surface.

#### **Public Drinking Water**

Perth relies heavily upon groundwater resources to provide drinking water to consumers. Accordingly, specific areas are identified for protection in legislation to ensure that Perth can continue to receive safe, good quality drinking water to protect public health for now and into the future at a reasonable cost to consumers.

- Priority 1 (P1) areas are defined and managed to ensure there is no degradation of the quality of the drinking water source with the objective of risk avoidance.
- Priority 2 (P2) areas are defined and managed to maintain or improve the quality of the drinking water source with the objective of *risk minimisation*.
- Priority 3 (P3) areas are defined and managed to maintain the quality of the drinking water source for as long as possible with the objective of *risk* management.
- Not assigned. Priority areas have not yet been assigned to this source.
- N/A. Not in a public drinking water source area.

#### Disclaimer

The material in this report is owned or licensed by the State of Western Australia represented by the Department of Water, unless otherwise stated.

Material in this report (including written words, logos and images) is intended for your general use and information. You are free to copy and distribute any of the material so long as it is provided unaltered and complete including this copyright notice, is used in compliance with the Copyright Act 1968 (Cth) and does not breach any other Australian law.

No warranty is given as to the accuracy or currency of the material on this site. The material is made available on the understanding it does not constitute professional or expert advice. All users should exercise their own skill and care and should obtain appropriate advice before using the material for any purpose.

By using this report, each person, to the extent permitted by law, releases and indemnifies the State of Western Australia and its officers, employees, agents and others acting under its control from and against all claims and liability in relation to any material on this site. In no event shall the State of Western Australia be liable to any person for any loss or damage suffered, directly or indirectly, as a result of the use of any material on this site.

The material in this report may include views of third parties which do not necessarily reflect the views of the Department of Water.

Links to web sites are inserted for your convenience and do not constitute endorsement of any material on those sites, or any associated organisation, product or service.